

# [IN-BETWEEN] HOUSES



Final Degree Project 2021
[IN-BETWEEN] HOUSES

telier Matéricos Periféricos

**student** Candela Botta

mentorMg. Arq. Ana Valderramateaching assitantArq. Alejandra Guash







## table of content.

01. introduction.	006	03. district scale	030	06. conclution	090
(in -between) houses: abstract.	008	The emptiness as a backdrop.	032	(in-between) houses: conlution	092
		Ways of inhabiting void.	033	Bibliography	094
02. urban scale	010	The architectural project.		3 1 7	
		<ul> <li>High-density housing.</li> </ul>	034		
Annex 01: the city	012	<ul> <li>Medium-density housing.</li> </ul>	050		
The urban challenge:		<ul> <li>Low-density housing</li> </ul>	060		
making city within the city.	014				
Site technical analysis.	018	04. domestic scale	070		
Site perceptual analysis No.1:					
colection.	020	Contemporary living.	072		
Site perceptual analysis No.2:		Typologies	074		
photographic record.	022	71 3			
Annex 02: mat-building concept.	024				
Interweaving the urban fabric.	026	05. materiality	084		
Master plan.	029				
		Constructive details	086		







introduction

(in- between) houses: abstract.

#### [IN-BETWEEN].

(According to dictionary)

"It indicates that something or someone is located in some point of the space separating two things or it is in the middle of them. It could refer to a period of time or to a place."

The project proposes the **in-between houses** concept community and exchange which create new meanings.

stream and the Paraná river.


perceptual analysis of the site. The former is related situations. to the analysis of the site background: connectivity, urban fabric, infrastructure system. Whereas, the project is understood as a mat-building- concept participation. introduced by Alison Smithson as an organizational strategy.

as domestic space and open spaces between buildings. constructed from relations among elementary units a reconsideration and rethinking of contemporary habitat. This means as places of spontaneous social interaction, which are able to repeat themselves and spread out. This compositional network allows to dissolve polarities: urban-rural, city-river, nature-architecture, public-The site to the projectual exploration is the periphery private, house-city. The concept basically revolves on the of Rosario for being the scene of new urbanization and importance of the relation between objects. This means urban sprawl. This incremental urban growth results in a between the shape and the surrounding empty space. disjointed and fragmented territory which is presented as Therefore, the project is based on interconnection, closea challenge and an opportunity to interweave the fabric knit patterns of association, and possibilities for growth, urban. Particularly, the site is located in the city of Pueblo diminution and change. In addition, the lack of formal Esther between consolidated residential fabric, the Frías definition is precisely the key to their potential multiplicity,. It allows to create a heterogeneity of densities and mixed uses typologies which respond to a The design process arises from the technical and great diversity of contemporary family and socio-cultural

The elementary unit cell of the system is the perceptual analysis refers to a personal interpretation housing. It is presented as temporal parenthesis between of the site which has been translated into a collection of what is and what will be, as it is not something finished "in between situations". As a result of this research, the but rather awaiting modification over time through user

I truly hope this work challenges conventional

Finally, the planning approach is based on a system approaches to periphery and city design while prompting



urban scale

# "Cities are an immense laboratory of trial and error, failure and success".

Jane Jacobs: "The death and life of great american cities" (2011)

¿What is a city? A place with plenty of people. A public space, open and protected. A place, that is a material fact that produces meaning. A concentration of meeting points. The city appears as the place of opportunities, initiatives and individual and collective freedoms. It is not only the place of intimacy, but also the place of political participation. Is the city dead? Is it in crisis? The city of the street and the square, of the public and civic space, the city of mixtures and contacts, is it a residue of the past?

In this context, the fragmented areas and the opening spaces are presented as a challenge and an opportunity for interweaving the urban fabric. A new strategy emerges for territorial construction composed of socially and

Between the 1990s and the early 2000s, urbanizations functionally heterogeneous urban fabrics where public provides environmental and landscape conditions of of the periphery underwent a process of dissolution. This space and housing become key elements in the fabric's great interest to the region. The riverside is characterized

> So, what are the decisive urban challenges for "building a city within the city"? The answer is almost obvious: centers, urban fabrics, mobility, and always

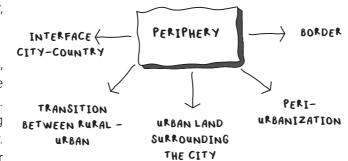
The site: Pueblo Esther.

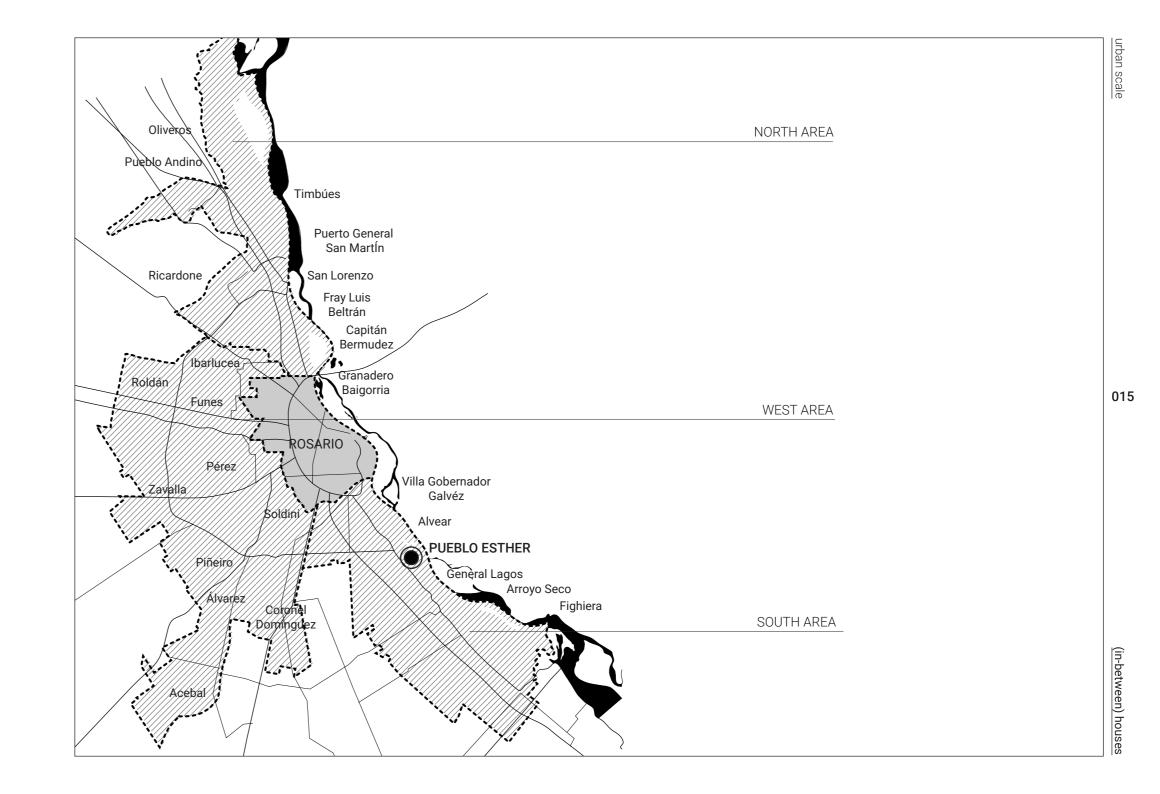
The South Metropolitan Area of Rosario comprises the condition. municipalities and communes located along the Paraná River which are structured around the General Mitre railway lines and Provincial Route No. 21. It is composed areas. The periphery thus becomes the stage for extensive of a "system of cities" and intermediate rural areas, involving the districts of Villa Gobernador Gálvez, Alvear, Pueblo Esther, General Lagos, Arroyo Seco, and Fighiera

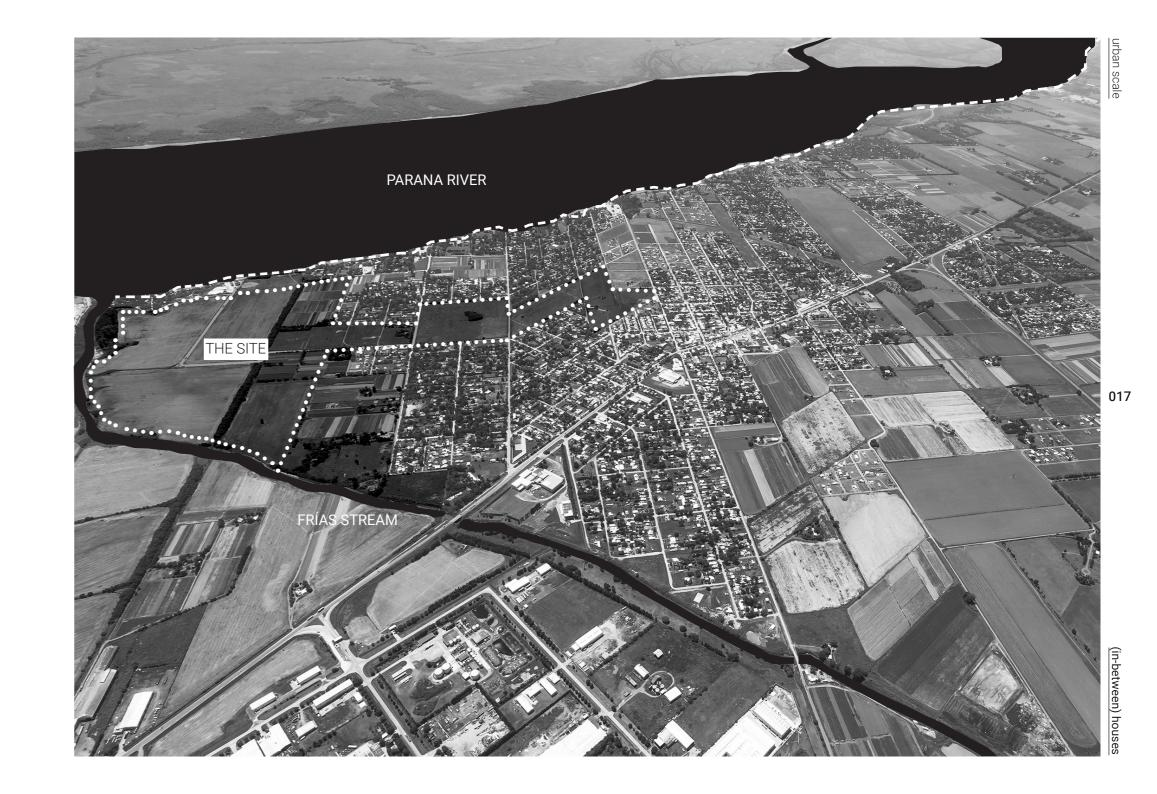
> The site is located twenty kilometers from Rosario, in the city of Pueblo Esther. It is structured between the Bartolomé Mitre railway lines and Provincial Route No. 21 The urban area of Pueblo Esther primarily develops along Route No. 21, gradually losing density towards the river The presence of the Frías stream and the Paraná River

by a mix of uses and its natural charm.

The challenge lies in the fragmented areas of the territory- a consequence of the urban growth of the city, which have resulted in a dispersed and discontinuous urban fabric. Due to this situation, the areas between the residential fabric, the Frías stream, and the Paraná River present themselves as a place for project experimentation because of their "interweaving"









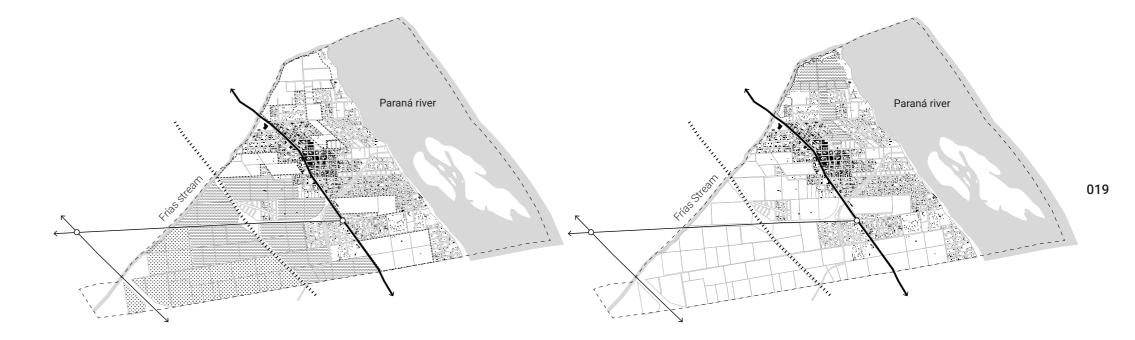
- Main access provincial route nº 21
- ■ Rail system
- New access and revaluation of existing structuring pathways
- ····· Coastal road

#### **EXISTENTING INFRASTRUCTURES:**

01 Anphitheatre I 02 "Santo Domingo" Retirement House I 03 Camping I 04 Sports centre I 05 Cultural Center of Pueblo Esther I **06** Medical Care Center I **07** "Octavio Alvarado" Aerodrome I 08 School nº 427 "Brigadier Lopez".

#### EXISTENTING INDUSTRIES:

09 UABL Shipyard I 10 UltraPetrol I 11 Alvear Industrial Park I 12 CINA SRL I 13 Sand vendors.



#### **URBAN FABRIC:**

- Residential zone
- Informal settlements

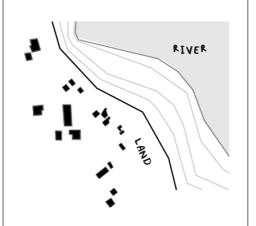
#### AGRICULTURAL ZONE:

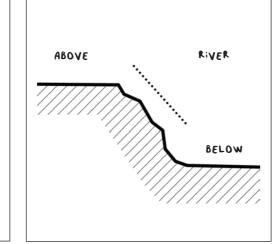
- Rural
- Peri-urbanisation
- ····· Dispersion and discontinuity of urbanized areas

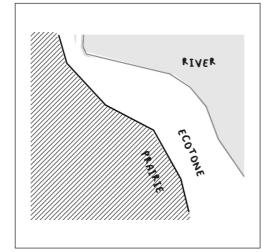
#### LAYOUT STRATEGIES:

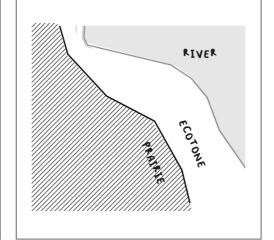
- New urban fabric
- ····· Protected natural area

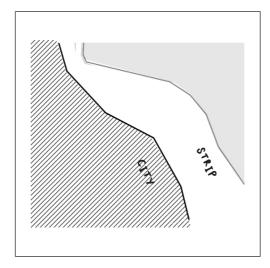
"IN-BETWEEN"

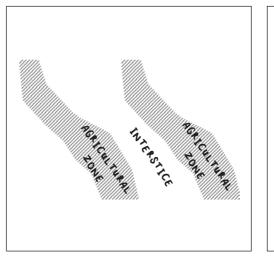


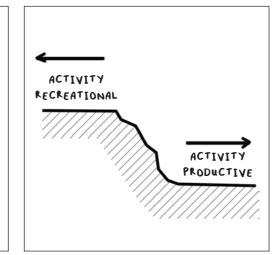


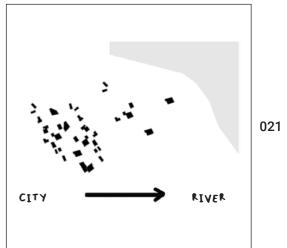












"Ma" is a Japanese term used to define the space between things that exist closely to each other. This means it is the interstice between them, the time or pause between one phenomenon and another. It is a place of tension between two elements, g as it can share characteristics of both or have particular characteristics of its own. 은 "Ma" can separate or link two opposing worlds, acting as a boundary or edge, or it can be transient, a space for exchange and

interaction, an intermediate zone.

**BORDER** 

Edge or shoreline: the line of separation between the river and the land - above and below. As a border, it represents a defined break between water and land, which can be natural or artificial. It allows for the connection or separation of both components.

**ECOTONE** 

It is an area where distinct ecosystems blend or transition into one another.

**BAND** 

Strip: an intermediate zone or the space between two distinct bodies. It represents an empty space that allows for interaction and exchange between the two components.

Interstice: refers to a space or interval between two parts of the same body.

**TENSION** 

The situation of a body being caught in A transitional space implies a the influence of opposing forces that exert attraction on it.

TRANSITION

gradual change from one way of being to another that is different but shares common characteristics.


















niat.

01 Woven mat.

**02** Anything densely interwoven.

#### building:

01 [noun]. Buildings that share certain characteristics.

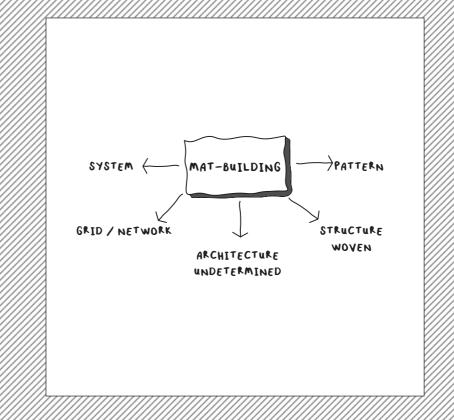
**02** [verb]. A way of structuring a project that involves the creation of a continuous, interconnected network of spaces.

Mat - building.

#### /stem·

**01** The integration of various elements to create a unified design solution that could be adapted to the context.

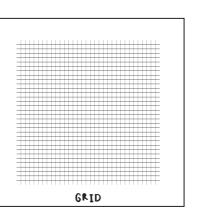
**02** The organization and arrangement of components or elements that work together to form a cohesive and functional whole.

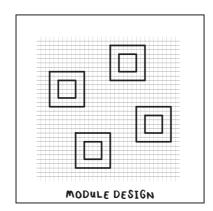


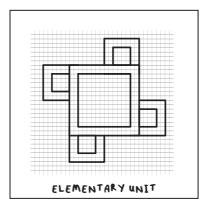
The site analysis - technical and perceptual and the research about the notion of mat-building involves topographic memory of the countryside to resurface. It is public space - streets, courtyards, and open spaces, the landscape. emerges from the relationship between these two scales, specifically in the interstices that exist between the urban structure and the unit cell.

The design module is defined by a modulated grid extended throughout the territory. An abstract organization is constructed from repetition, variation and deformation of the elementary unit. Thus, the proposal is composed of open and enclosed spaces, allowing to integrate different programs, facilities and activities. As a result of the design process, the horizontal urban gl structure develops denser along the consolidated edge of the existing urban fabric and gradually loses density towards the banks of the Paraná River and the margin of the Frías stream.

The void recreates a rural origin. It allows the considering the project as a framework. It allows for presented as a significant interstice where public space a transition between the rural and the urban, the city emerges as a structuring element of the city. The void and the river and it also be able to adapt to the existing establishes a new relationship between what was context. The project is resolved through the dialectic used to be nature and the countryside, and what now between two scales. The urban scale, takes the form of transforms into the city. Therefore the periphery has a new a transitional geometry that can be considered a matbuilding, and the smaller scale that is the house. The fabric with the intention to stitch together the urban with



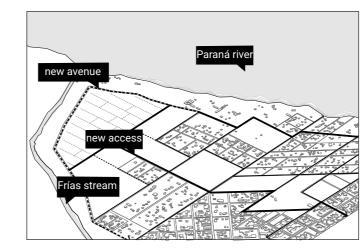




## **Interweaving the urban fabric:** structuring elements.

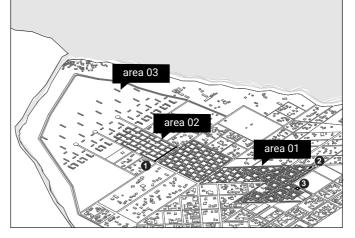
Understanding the city as a network system, the project is structured based on a hierarchy of associated elements that weave the mesh. Each of these elements is part of a higher system and, in turn, of the entire system.

#### Circulation and access.



- - New urban layouts.
- Redevelopment of existing circulation system.
- \_\_\_ Opening of new rural roads.

#### Housing and facilities.

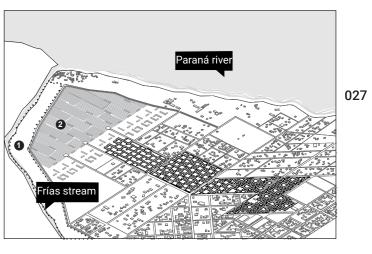


Area 01 high-density housing I Area 02 medium-density housing Area 03 low-density housing.

Facilities.

01 local market I 02 health center I 03 primary school and kindergarten.

#### Public spaces.



Pedestrian and cycling connections.

— Public spaces: 01 Metropolitan park | 02 Horticulture plots I Urban courtyards I Collective courtyards and vegetable gardens.





The emptiness as a backdrop.

The project not only introduces open spaces as in each sector, three types of spaces are defined: organizing and structuring elements of the city but also of the neighborhood. In fact, the different neighborhood units are composed of different housing typologies grouped around a central courtyard which allow a hierarchy of public and collective spaces.

architectural design. These courtyards have the starting point for some spontaneous activities. capacity to be filled with the energy of different possible lives and can be experienced for moments without having a predefined use. The courtyard as a backdrop suggests that by using these spaces and filling them with everyday objects, they acquire identity. Thus, the courtyards become places of interaction, of contact between people, of urban animation, and community expression. The voids provide meaning to the daily lives of the inhabitants. Two generated by the geometric arrangement of thhousing types of courtyards are defined: appear as a resource that allows intimacy and density, creating a transition between the chaos of the city and domestic space.

As a result of the urban fabric, the voids acquire different qualities depending on their scale and relationship with the built space and the street. Therefore, and accessible only to the residents of that complex, they

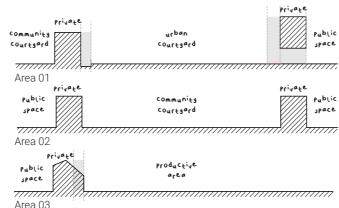
the urban fabric and the neighborhood unit. The "life" between the inside and the outside. Some tasks that could between buildings" encompasses a wide range of be considered private are shifted to the edge zone through activities: walking from one place to another, window these semi-private spaces. They provide a safe and shopping, conversations, encounters, exercises, dances, comfortable place where people establish visual contact The concept of emptiness as a backdrop refers to the recreational activities, exchanges and commerce. One with their surroundings, an essential factor for a street or empty quality of the courtyards, a consequence of the can observe games and street performances. It is the a city sector to acquire vitality.

> **Courtyards** are spaces generated by the arrangement of the housing units, inviting social manifestation and interaction among neighbors. They are the everyday spaces for games, casual interactions with others, daily journeys between various activities and encounters. They

- <u>Urban courtyards</u>, of a semi-public nature, as they are open towards the exterior, they serve as a transitional space between the public and the private realm.
- Community courtyards, serving as a nexus between the different residents. As they are enclosed

foster community connections.

Semi-private spaces, such as galleries and semi-Public space, including streets and interstices between private courtyards, act as thresholds of exchange






Ways of inhabiting void.


FESTIVALS AND PERFORMANCES







VEGETABLE GARDENS



GAMES



NEIGHBORHOOD MEETINGS



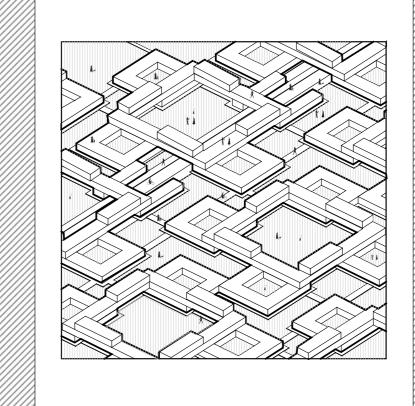
LOCAL FAIRS

### The architectural project:

high-density housing

The neighborhood units in this sector are structured around a network of vertical accesses, pedestrian streets, elevated walkways, and urban and community courtyards. These units consist of four different housing typologies designed across three levels. The ground-floor dwellings have direct access from the street, while access to the upper-level dwellings is provided through "streets in the air". These elevated streets are designed as spaces that can be adapted to the density and situation of the project, sometimes serving as thoroughfares and other times as gathering spaces. They create a system of interconnected spaces that enhance the close relationship between the dwellings and the exterior space they face. In this way, small elevated neighborhoods are formed.

Due to the density and proximity to the city center, most of the facilities are located in this sector, including a school and a health center. Along the main road connections, commercial premises such as cafes and grocery stores are situated.





## GROUND FLOOR PLAN

#### 1.0 COMMUNITY SPACES

- 1.1 Community courtyards
- 1.2 Bicycle parking
- 1.2 Access to the upper-level dwellings

#### 2.0 COMMERCIAL SPACES

- 2.1 Cafe
- 2.2 General store

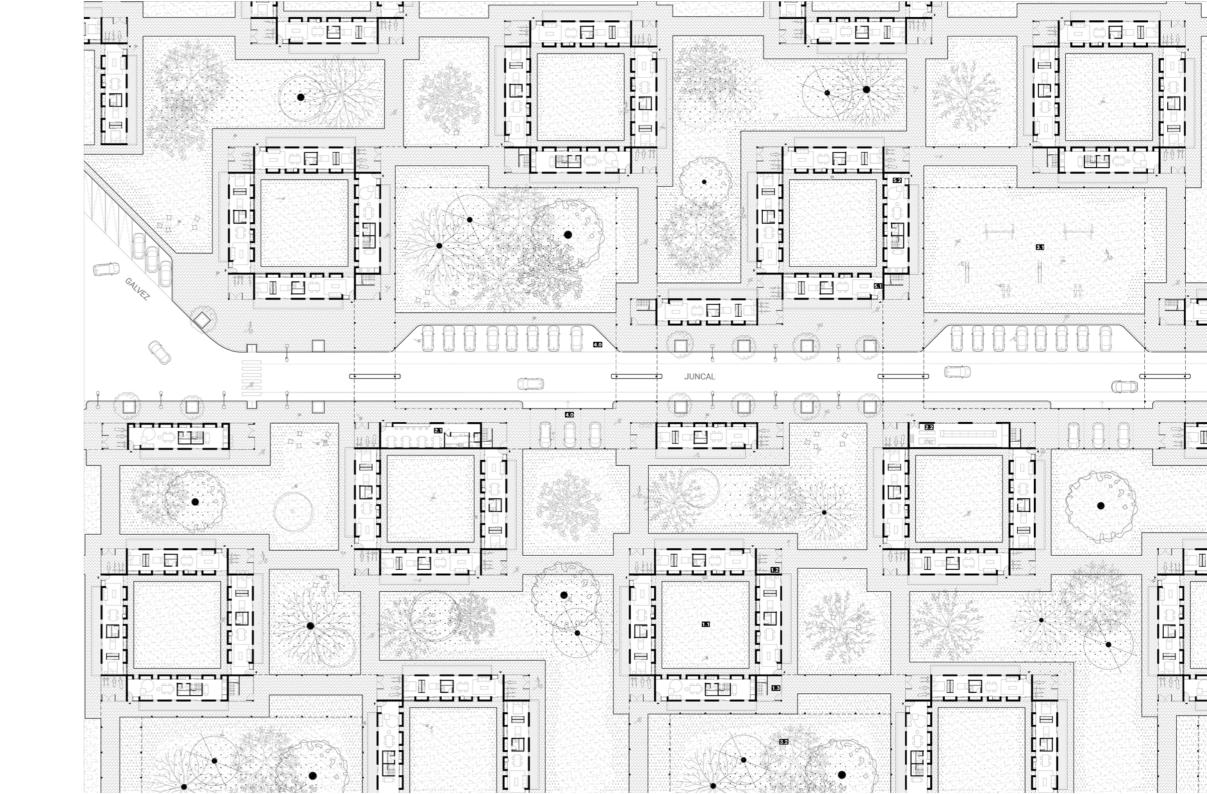
#### 3.0 PUBLIC SPACES


- 3.1 Park
- 3.2 Urban courtyards

#### 4.0 PARKING

#### 5.0 HOUSINGS

- 5.1 Typology 1A [60 m<sup>2</sup>]
- 5.2 Typology 2A [120 m<sup>2</sup>]





Community courtyard





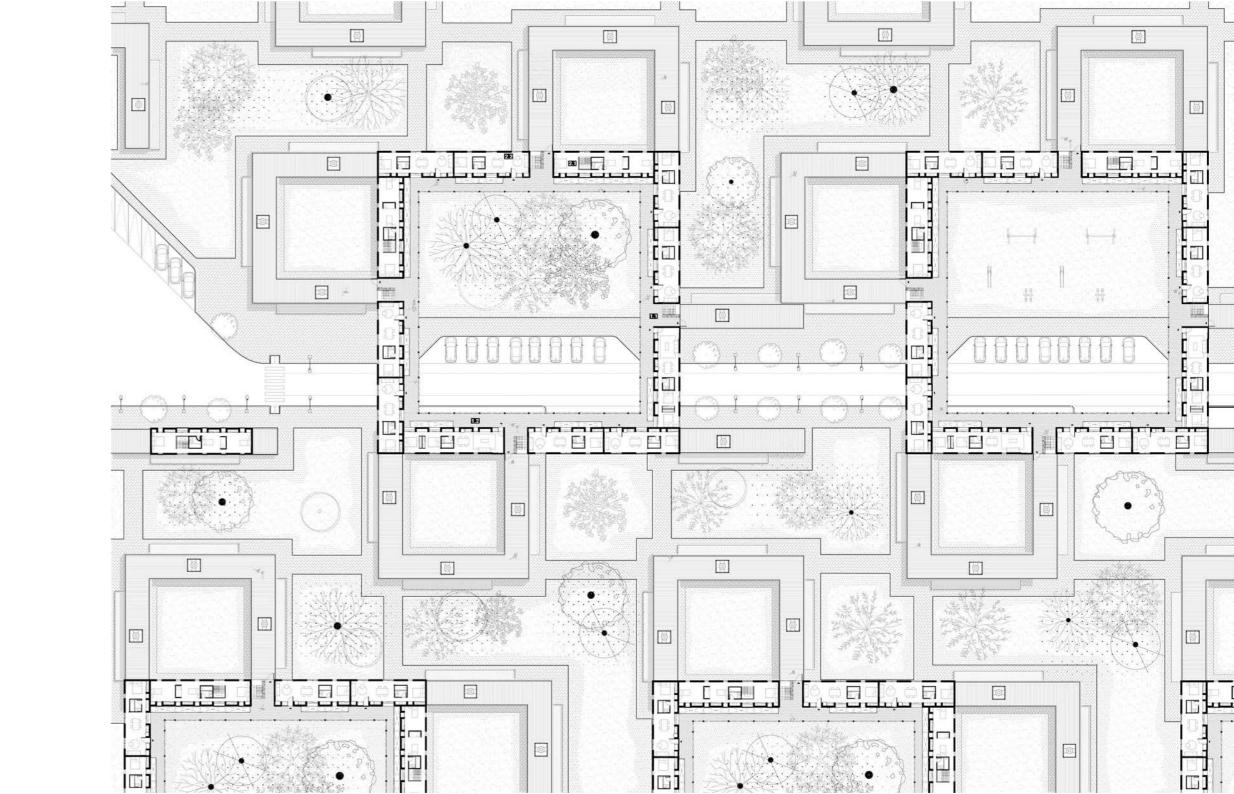
FIRST FLOOR [+2.90 mts] 0 6 12


#### 1.0 COMMON ΔREΔ

- 1.1 Access to the upper-level dwellings and deck
- 1.2 Circulation I Access to dwellings

#### 2.0 HOUSINGS

- 5.1 Typology 2A
- 5.2 Typology 3A [45 m<sup>2</sup>]









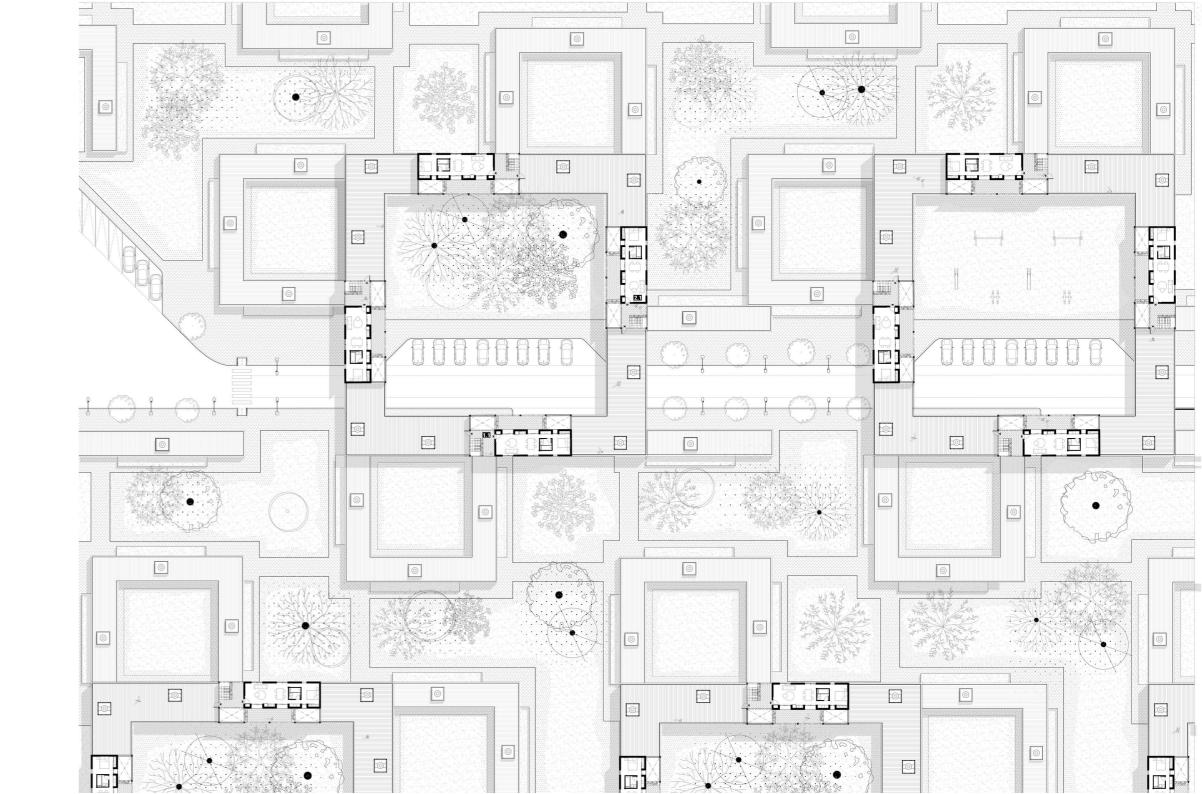
**SECOND FLOOR** [+5.80 mts] 0 6 12

1.0 COMMON SPACES


1.1Circulation

2.0 HOUSINGS

2.1 Typology 4A [45 m<sup>2</sup>]

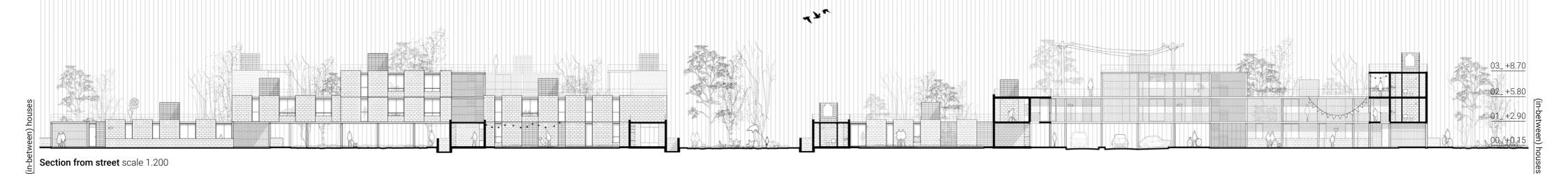






Section from courtyard scale 1.200

 $^{048}$ 

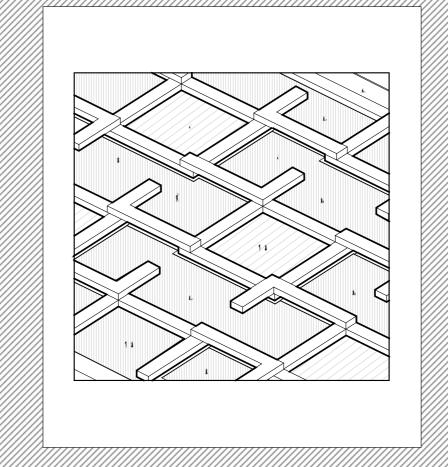


# (In-Detweet) nouses

#### The architectural project:

medium-density housing

The basic unit that forms the urban fabric is deformed and transformed into larger-scale units. This allows for larger courtyards and a decrease in the number of homes, resulting in lower density. It serves as a transitional area between the rural zone and the urban area. Productive activities are introduced within the community courtyards, such as vegetable gardens for the consumption of the inhabitants. Consequently, the project incorporates facilities and infrastructure to support the logistics of the gardens, including a local market, shared sheds for storing tools and harvested goods. Pedestrian and cycling connections are maintained for internal circulation, but neighborhood access roads are added. The neighborhood units consist of two housing typologies designed in two levels all of them with direct access from the street.





## GROUND FLOOR PLAN

#### 1.0 COMMUNITY SPACES

- 1.1 Vegetable gardens
- 1.2 Storage and warehouse shed

#### 2.0 ACCESS


- 2.1 Main access
- 2.2 Access to vegetable gardes
- 2.3 Access to the upper-level dwellings

## 3.0 PUBLIC SPACES

- 3.1 Urban courtyard
- 3.2 Park
- 3.3 Recreation

#### 4.0 HOUSINGS

4.1 Typology 1B [90 m<sup>2</sup>]

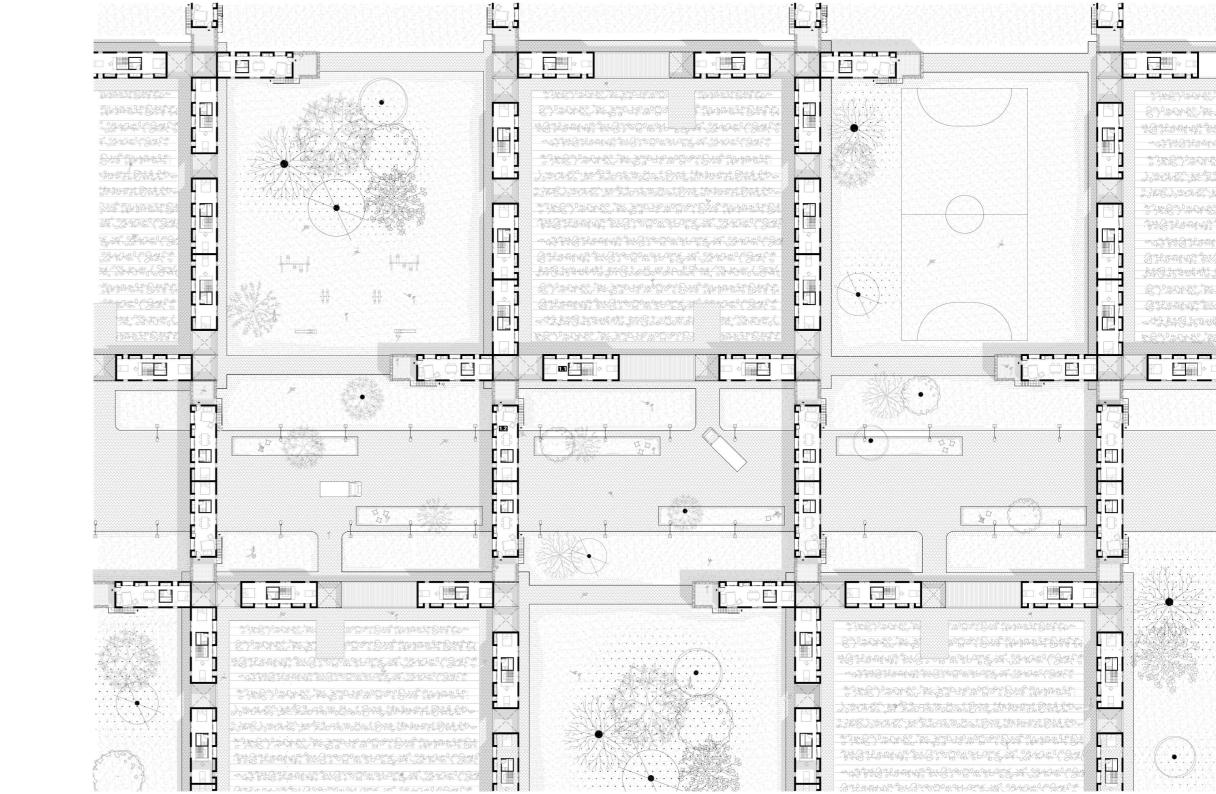




1.0 HOUSINGS

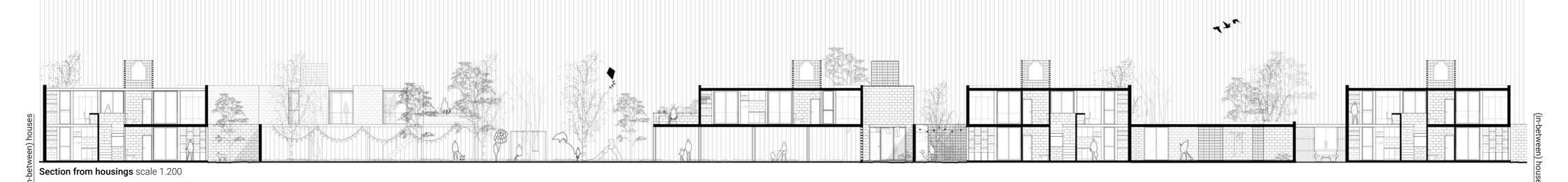
1.1 Typology 1B

1.1 Typology 2B [45 m<sup>2</sup>]





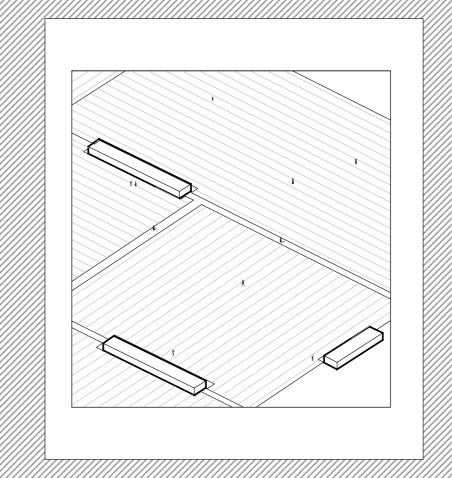
Section from community spaces scale 1.200



#### The architectural project:

low-density housing

This last district is structured around a network of rural roads. The rural way of life is maximized through the dispersed arrangement of rural homes across the territory in relation to their respective productive areas. This sector is primarily intended for family vegetable production units, along with other types of production such as agriculture, fruit farming or floriculture, allowing people to live and work there




2.1 Typology 1C [180 m<sup>2</sup>]

1.0 PRODUCTIVE AREA

GROUND FLOOR PLAN





STEEN WARE THE EARLY WALLONE FOR THE SEEL FOR

WIES DECEMBER OF SUPPLIES OF S

ET SEE THE SELECTION BY EVER SELECTION OF THE SEE SECTION OF THE SEE SECTION OF THE SECTION OF T

TO THE PARTY TO THE WAY TO WE TO SENT WHEN THE PARTY OF T

ON THE WAS THE SOUTH OF THE SOU

Jacks Je Fork William English English English

A SEE THE WAS SEED AND WELLES OF WORKERS SEED AND SEED AN

FE THE TOWN AND THE CONTRACTORS IN THE WARRENCE SEE CONTRACTORS AND WELL SEED CONTRACTORS AND WELL SEED

THE THERE WE WE WAS A SEE TO THE PARTY OF TH

THE PROPERTY OF THE PROPERTY O

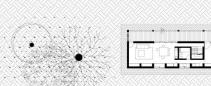
ENDUSTRICE TO THE WORLD STORE TO SENTER STORES

LAS ANGLOS DE LA BARRANTE DE LA CONTRACTOR DE LA CONTRACT

ENERGY IN STEED AND HOUSE EVEN WHEN THE EXECT.

ENTURY TO THE TOWN THE FIT SENT WINDS TO

TETHER WE THE TOTAL WELLE STEET SEARCH SEET






Productive area

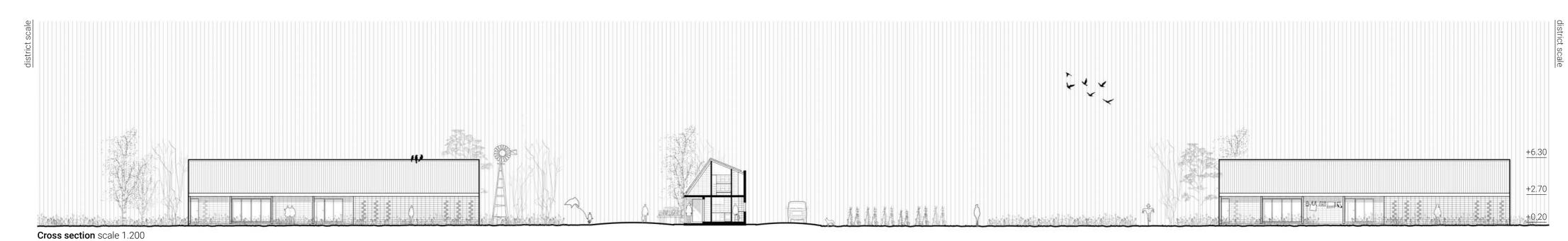


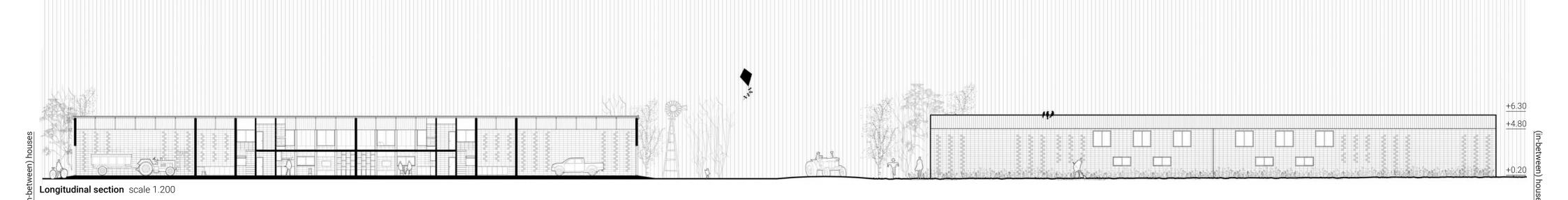
TOP FLOOR PLAN

1.0 HOUSINGS 1.1 Typology 1C











domestic scale

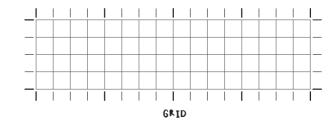
flexibility.

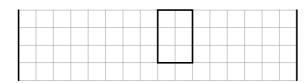
a container, divided by a central core that creates two enable people to personalize the dwelling in a unique way. large areas. One area is dedicated to social functions such as the living room, dining room, and kitchen, while the inside and outside. Therefore, the threshold becomes dwelling, the area where the interior and the exterior come

Despite the functional denomination of spaces, an overhang, a kitchen, a wardrobe, or a desk. This into contact. This is the place where the city meets the housing must allow for the realization of individual allows for a more flexible and adaptable interior space and buildings and the activities inside interact with the public and collective tasks: rest, work, easy movement and concentrates all necessary utilities within this "band" of space. adequate storage. Over the last three decades, the society space. Finally, the ensemble of everyday objects becomes composition has considerably changed. This should lead part of the last layer of variable information that shapes us to question how these changes are reflected in the the dwelling. As there is no hierarchy among the spaces, architecture of the homes we inhabit and to what extent the connections are not established through a corridor

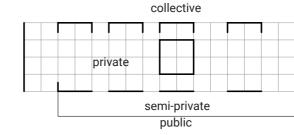
The house inherently carries the condition of reference. Paradoxically, with the increasing specificity being (in) complete. It represents a temporal parenthesis of lifestyles, there is a need to develop mechanisms of between what it is and what it will become since it does not present itself as a finished product but rather awaits modification over time through the user's The wide range of housing typologies that compose participation. Thus, the divisions between "rooms" the project arise from the transgression of a "prototype" or spaces appear as something "fictional," and the house." The dwelling is organized into a single space, like furniture and objects are interchangeable pieces that

Most of the housing typologies have a private or other area is the private zone containing the bedrooms. semi-private courtyard or galleries that serve as a The boundary is seen as both an envelope and a partition, transition between the house and the street or between creating a device that liberates the interior space and the interior and the exterior. In other words, it is the simultaneously regulates the relationship between the threshold through which one enters and exits the

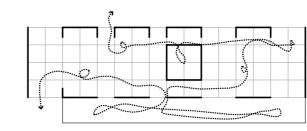




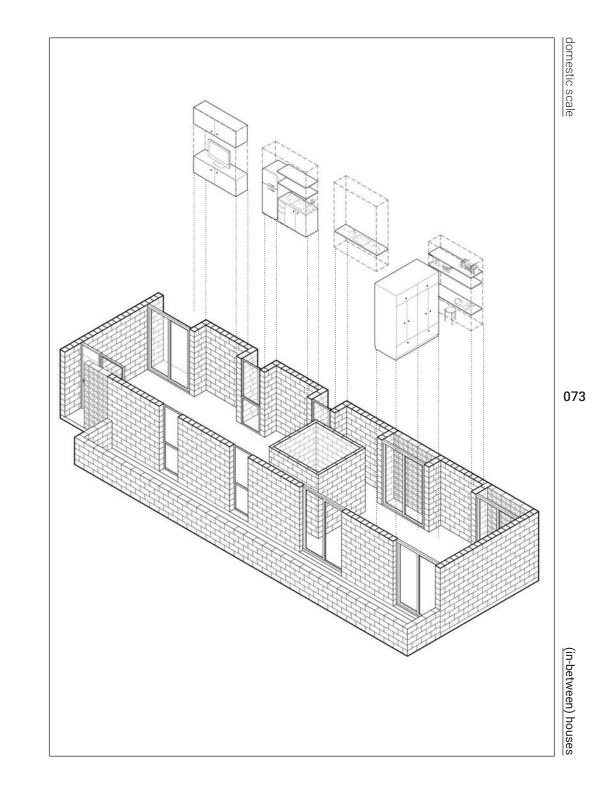
SOCIAL / SERVICE / INTIMATE



TRANSITION SPACES

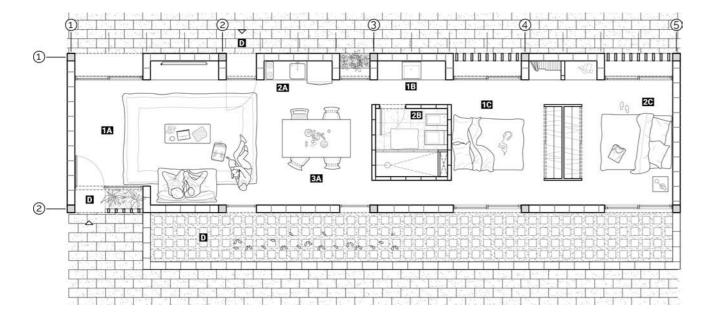


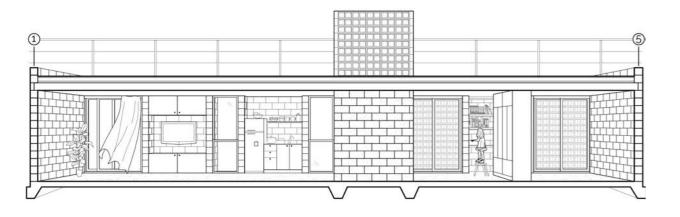
CIRCULATION



074

Covered area 60 m<sup>2</sup> I Courtyard area18 m<sup>2</sup>






A. Social: 01 Living room | 02 Kitchen | 03 Dining room

B. Service: 01 Sink I 02 Bathroom

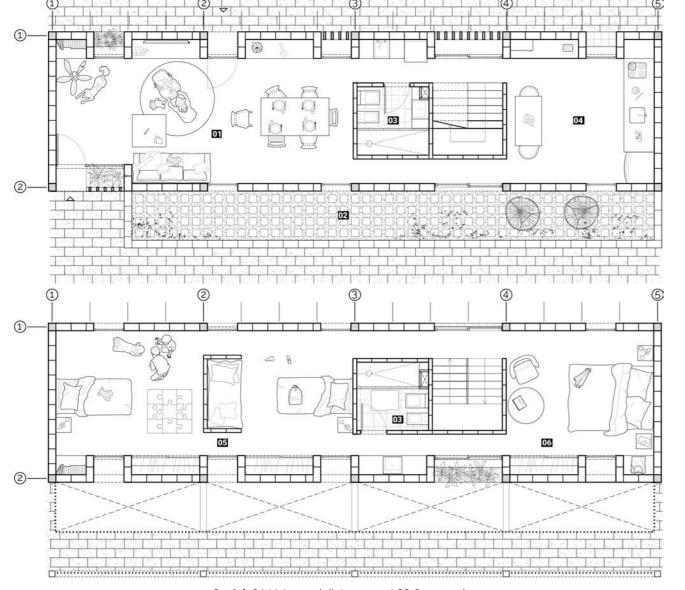
C. Intimate: 01 Bedroom I 02 Bedroom

D. Courtyard and entrance



 $\frac{\circ}{=}$  TYPOLOGY 2A - COURTYARD HOUSE

Covered area 120 m<sup>2</sup> I Courtyard area 18 m<sup>2</sup>

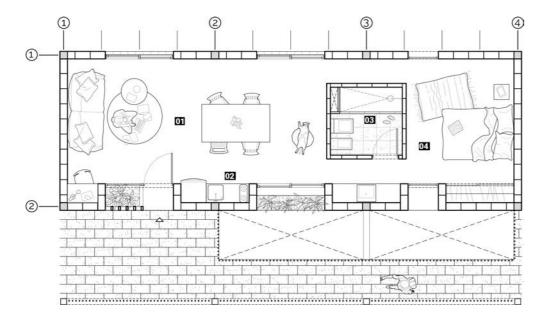


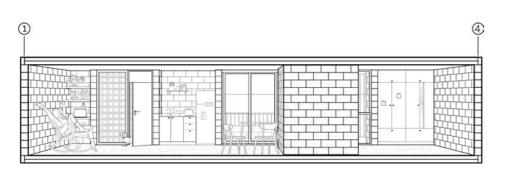
Social: 01 Living and dining room I 02 Courtyard Service: 03 Bathroom I 04 Kitchen

Intimate: 05 Bedroom I 06 Bedroom



Dining room

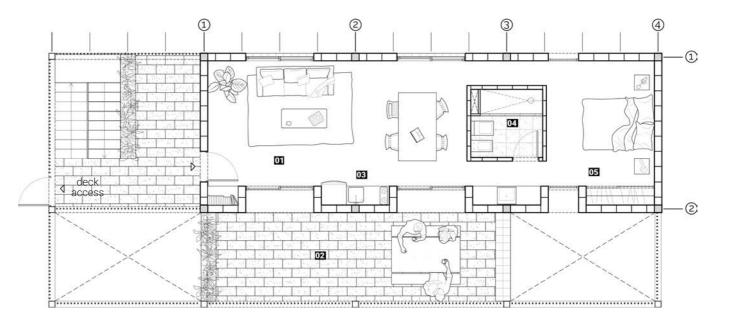


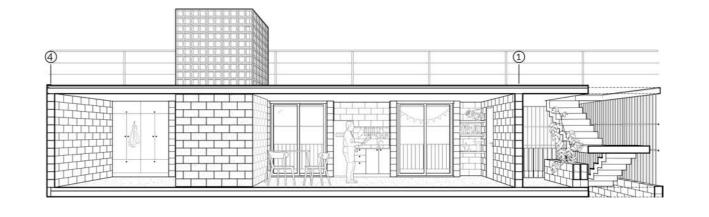


Social: 01 Living and dining room Service: 02 Kitchen I 03 Bathroom Intimate: 04 Bedroom

## TYPOLOGY 4A - STUDIO

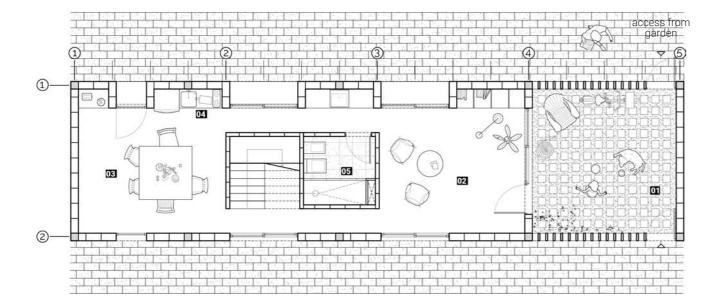
Covered area 45 m<sup>2</sup> I High-rise courtyard 18 m<sup>2</sup>

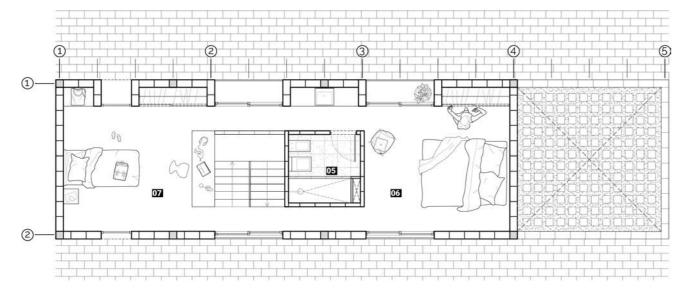




Social: 01 Living and dining room I 02 High-rise courtyard Service: 03 Kitchen I 04 Bathroom Intimate: 05 Bedroom

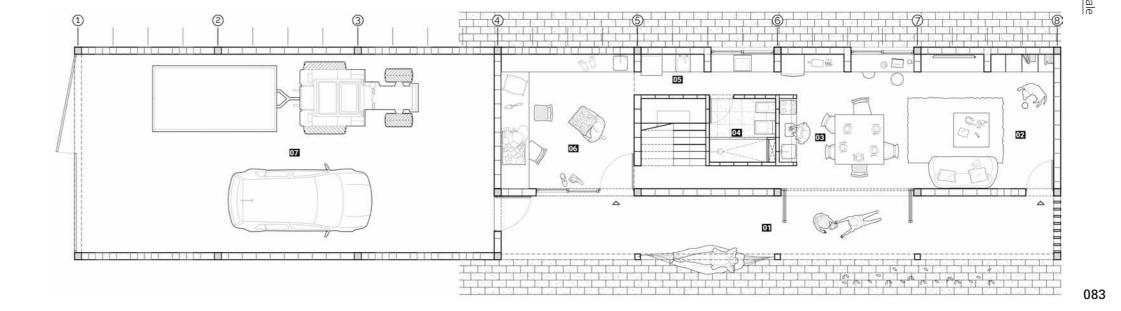
Covered area 90 m<sup>2</sup> I Courtyard 16 m<sup>2</sup>

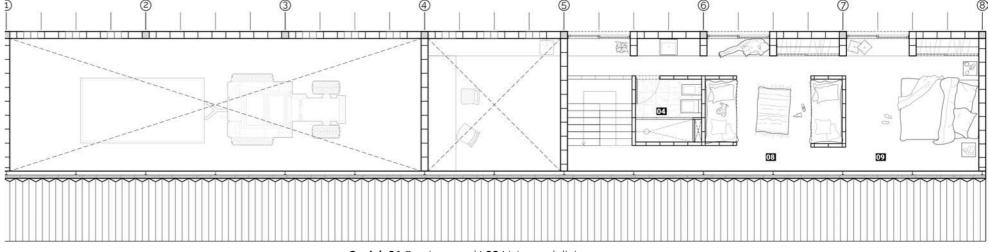




Social: 01 Courtyard - Entrance I 02 Living I 03 Dining room Service: 04 Kitchen I 05 Bathroom Intimate: 05 Bedroom I 06 Bedroom - Studio



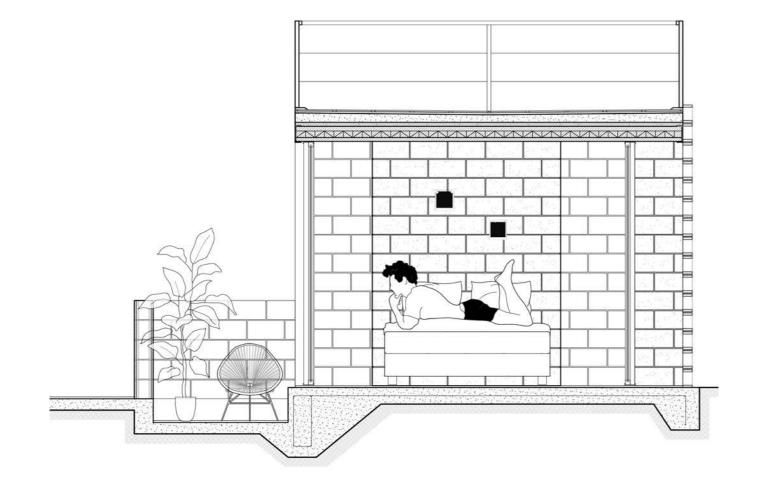




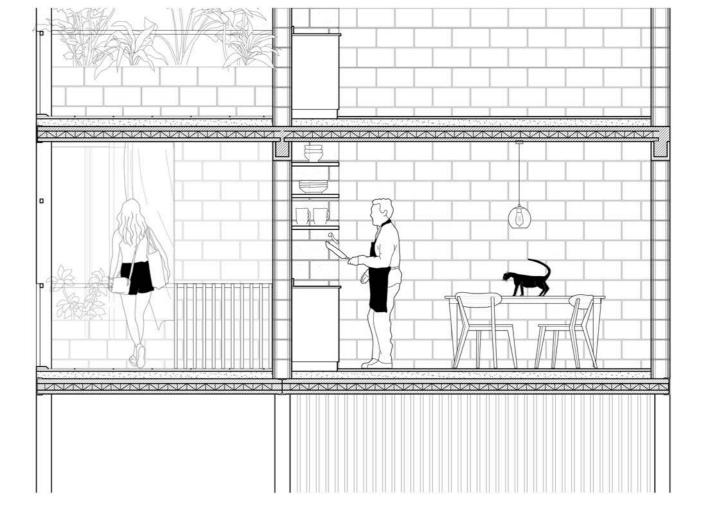
Social: 01 Semi-covered I 02 Living and dining room Service: 03 Kitchen I 04 Bathroom I 05 Laundry Productive: 06 Working area I 07 Shed Intimate: 08 Bedroom I 09 Bedroom



materiality

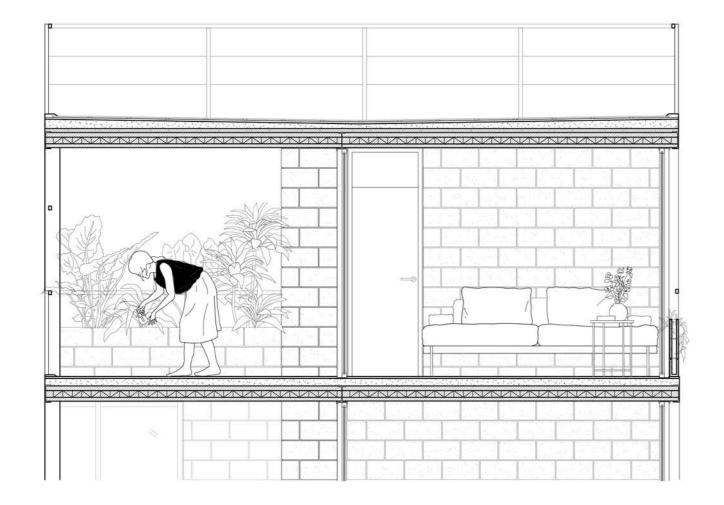


SECTION 1.40 ground floor



SECTION 1.40

level 01



SECTION 1.40

level 02



arrived at the following reflections:

At the **urban scale**, the project opens up the debate lifestyles. about urban forms, challenging and reflecting at the same time on the ways of constructing the periphery and Latin American cities. The transformations that have occurred in recent years demand renewed approaches. Therefore, and growing as needed, and creating open, enclosed, growth and maturation both professionally and personally and semi-open spaces of different scales. This approach aims to create a more flexible and adaptable urban environment that can respond effectively to the evolving needs of its inhabitants and the dynamic nature of င္ contemporary urban life.

the space between things that exist close to each appropriations. Often, generating space is simply the that began at "Universidad Nacional de Rosario". other. In other words, the interstice between the act of freeing up areas, creating "voids" as stages for a urban fabric and the dwellings. At the domestic scale, the complex and exciting social life, which would be devoid of (in-between) houses is conceived as something real existence if there were no "someone" to experience

At the **domestic scale**, dwelling needs to be rethought, considering various factors that were not previously In this context, the project allowed me to focus on contemplated, such as working from home, three elements through which this work was structured: demographic changes that have impacted the size of the city, the neighborhood, and the dwelling. As a result, I homes, communication technology, and different ways of utilizing space. The home is then understood as a container space that allows for the breakdown of different

Finally, the project can be seen as the result of understanding and comprehending our role as architects within society. It also serves as a witness to my journey a new urban morphology is proposed, considering the through the University: a classroom, a workshop, a trip, city and architecture as systems capable of adapting or a conversation and at the same time, it is a part of my

At the **district scale** there is an emphasis on I hope this work has challenged and intrigued you as houses, both at the urban and domestic scale. In the creating spaces for gathering and exchange, versatile in much as it has done for me because it is not a final point, urban scale, the term (in-between) houses refers to their uses and animated by various individual and collective but rather part of my journey and knowledge formation

ITHANK YOU!

Bibliography.

- Alison Smithson: "How to recognaize and read mat-building" en "Architectural Desing". September 1974.
- Ángela Rodríguez Fernandez: "Las calles en el aire. Paralelismos entre la vida y la arquitectura" in Cuadernos de notas 14.
- Departament de Pojectes d'arquitectura de la Universitat Politécnica de Catalunya: "**Mat-building**" in "Documents de projectes d'arquitectura 28/29". 2011.
- ECOM: "Pueblo Esther" in "26 estrategias locales, un planeamiento metropolitano". November 2016
- Gonzalo Diaz: "Golden Lane. Sobre la cualidad vacía del espacio público en la obra de los Smithson" in "Vivienda colectiva: sentido de lo público". November 2011.
- Jan Gehl: "Ciudades para la gente". Ediciones Infinito, Buenos Aires; 2014.
- Jordi Borja y Zaida Muxí: : **"El espacio público, ciudad y ciudadanía"**. Ed. Electa; 2003
- Josep Maria Montaner: "Sistemas arquitectónicos contemporáneos". Editorial Gustavo Gili, Barcelona; 2008.
- Patricia Andrea Piquel Martinez: "Los espacios de transición en la vivienda colectiva de Alison y Peter Smithson". Universitat Politècnica de València; 2016.
- Zaida Muxi Martínez: "Revisar y repensar el habitar contemporáneo". ETSAB-FPC.